# Cuyama Valley Groundwater Basin

# Draft Groundwater Sustainability Plan: Projects and Management Actions



April 2019

This page intentionally left blank.





#### **Table of Contents**

Chapter 7	Projects and Management Actions		
	7.1	Introduction	7-5
	7.2	Management Areas	7-5
	7.3	Overview of Projects and Management Actions	7-7
		7.3.1 Addressing Sustainability Indicators	7-8
		7.3.2 Overdraft Mitigation	
		7.3.3 Water Balance Management for Drought Preparedness	
	7.4	Projects	
		7.4.1 Flood and Stormwater Capture	7-11
		7.4.2 Precipitation Enhancement	
		7.4.3 Water Supply Transfers/Exchanges	7-20
		7.4.4 Improve Reliability of Water Supplies for Local Communities	7-22
	7.5	Water Management Actions	7-25
		7.5.1 Basin-Wide Economic Analysis	7-25
		7.5.2 Pumping Allocations in Central Basin Management Area	
	7.6	Adaptive Management	
	7.7	References	7-32
Tables			
Table 7-1.	Propo	sed Projects, Management Actions,	

and Adaptive Managemer	U		7-7
Table 7-2. Summary of How P	rojects and Manag	gement Actions	
Address Sustainability Inc	dicators	-	7-9

## Figures

Figure 7-1: CBGSA Management Areas	.7-6
Figure 7-2: Groundwater Recharge Potential in Santa Barbara County7	
Figure 7-3: Potential Change in Groundwater Storage from Precipitation Enhancement7	'-17
Figure 7-4: Glide Path for Central Basin Management Area	
Groundwater Pumping Reductions7	'-29





#### Acronyms

Basin	Cuyama Valley Groundwater Basin
CBGSA	Cuyama Basin Groundwater Sustainability Agency
CCSD	Cuyama Community Services District
GSP	Groundwater Sustainability Plan
SBCWA	Santa Barbara County Water Agency
SGMA	Sustainable Groundwater Management Act
VWSC	Ventucopa Water Supply Company
CMWC	Cuyama Mutual Water Company
CEQA	California Environmental Quality Act
NEPA	National Environmental Policy Act
AF	acre-feet
AFY	acre-feet per year
AHOG	ground-based cloud seeding site





# Chapter 7 Projects and Management Actions

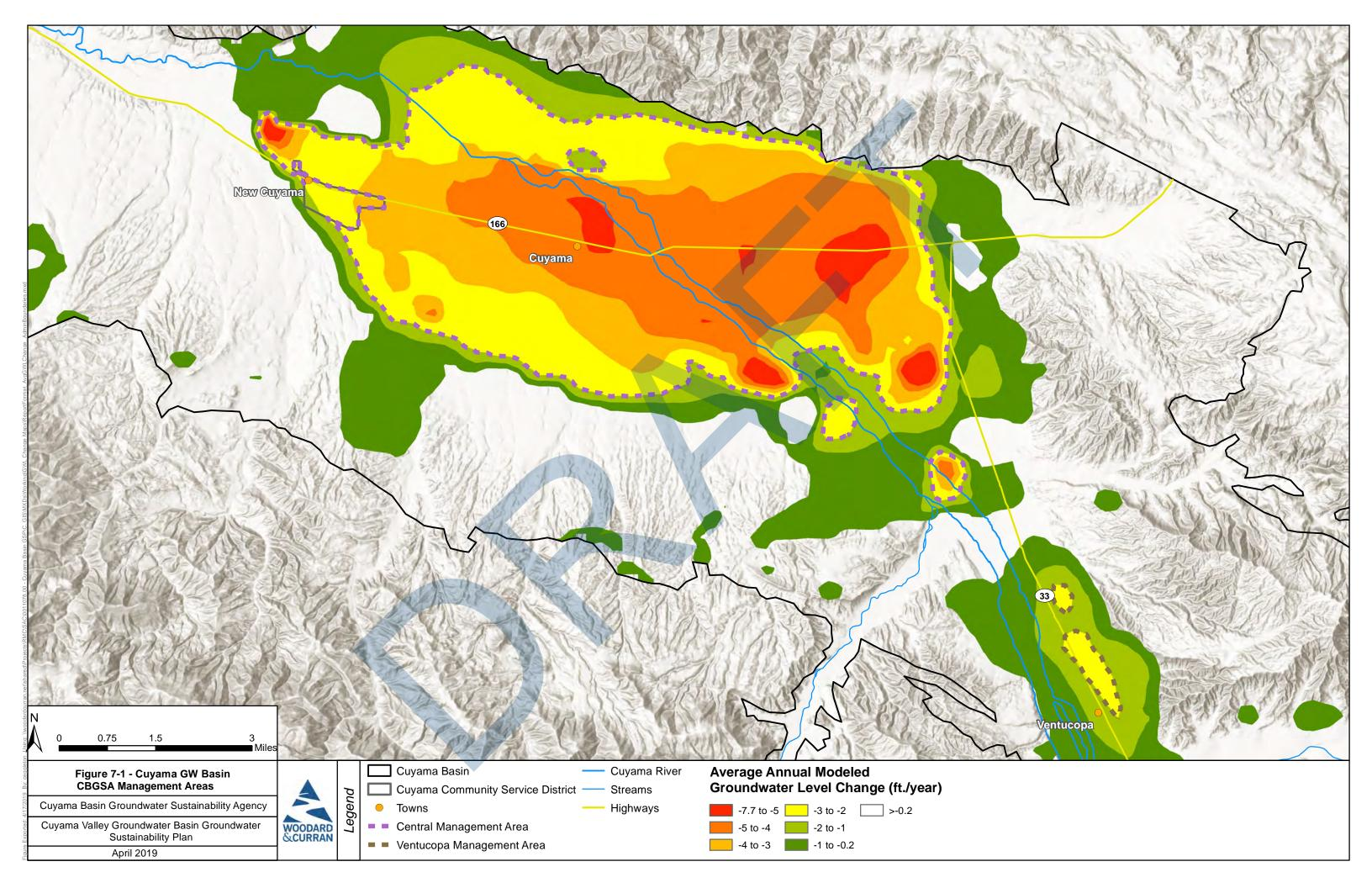
## 7.1 Introduction

This chapter of the Cuyama Basin Groundwater Sustainability Agency's (CBGSA's) Draft *Groundwater Sustainability Plan* (GSP) includes the Projects, Management Actions and Adaptive Management information that satisfies Sections 354.42 and 354.44 of the Sustainable Groundwater Management Act (SGMA) regulations.<sup>1</sup> These projects and their benefits will help achieve sustainable management goals in the Cuyama Groundwater Basin (Basin).

## 7.2 Management Areas

The CBGSA has designated two areas in the Basin as management areas: the Central Basin Management Area and the Ventucopa Management Area, which are both defined as regions with modeled overdraft conditions greater than 2 feet per year (see Figure 7-1). The Central Basin Management Area is located in the middle of the CBGSA area, and includes the community of Cuyama as well as the surrounding agricultural land uses that are located in areas with greater than 2 feet overdraft. While the Cuyama Community Service District (CCSD) service area also has modeled overdraft exceeding 2 feet, it is not included in the management area. The Ventucopa Management Area is located south of the Central Basin Management Area and includes the community of Ventucopa. The two management areas are generally separated from one another by the Santa Barbara Canyon Fault. Both are located nearly entirely within the boundaries of the Cuyama Basin Water District. The remaining areas in the Basin are not included in a management area, and generally operate with balanced groundwater pumping and recharge, based on modeling of Basin water budgets.

<sup>&</sup>lt;sup>1</sup> SGMA's requirements for GSPs can be read here: <u>https://water.ca.gov/LegacyFiles/groundwater/sgm/pdfs/GSP\_Emergency\_Regulations.pdf</u>







# 7.3 Overview of Projects and Management Actions

The CBGSA has developed a number of potential project and management actions to help address overdraft and move the Basin toward sustainability. Table 7-1 lists these proposed activities, along with their current status, potential timing, and anticipated costs. Benefits are summarized in Section 7.2 and discussed in detail in Sections 7.3 and 7.4.

Activity	Current Status	Anticipated Timing	Estimated Cost <sup>a</sup>
Project 1: Flood and Stormwater Capture	Conceptual project evaluated in 2015	<ul> <li>Feasibility study: 0 to 5 years</li> <li>Design/Construction: 5 to 15 years</li> </ul>	<ul> <li>Study: \$1,000,000</li> <li>Flood and Stormwater Capture Project: \$600-\$800 per AF (\$2,600,000 – 3,400,000 per year)</li> </ul>
Project 2: Precipitation Enhancement	Initial Feasibility Study completed in 2016	<ul> <li>Refined project study: 0 to 2 years</li> <li>Implementation of Precipitation Enhancement: 0 to 5 years</li> </ul>	<ul> <li>Study: \$200,000</li> <li>Precipitation Enhancement Project: \$25 per AF (\$150,000 per year)</li> </ul>
Project 3: Water Supply Transfers/Exchanges	Not yet begun	<ul> <li>Feasibility study/planning: 0 to 5 years</li> <li>Implementation in 5 to 15 years</li> </ul>	<ul> <li>Study: \$200,000</li> <li>Transfers/Exchanges: \$600- \$2,800 per AF (total cost TBD)</li> </ul>
Project 4: Improve Reliability of Water Supplies for Local Communities	Preliminary studies/planning complete	<ul> <li>Feasibility studies: 0 to 2 years</li> <li>Design/Construction: 1 to 5 years</li> </ul>	<ul> <li>Study: \$100,000</li> <li>Design/Construction:</li> <li>\$1,800,000</li> </ul>
Management Action 1: Basin-Wide Economic Analysis	Not yet begun	2020-2021	\$100,000
Management Action 2: Pumping Allocations in Central Basin Management Area	Preliminary coordination begun	<ul> <li>Pumping Allocation Study completed: 2022</li> <li>Allocations implemented: 2023 through 2040</li> </ul>	<ul> <li>Plan: \$300,000</li> <li>Implementation: \$150,000 per year</li> </ul>
Adaptive Management	Not yet begun	Only implemented if triggered; timing would vary	TBD

Draft Groundwater Sustainability Plan





#### 7.3.1 Addressing Sustainability Indicators

The proposed projects would contribute toward eliminating the projected groundwater overdraft described in the Chapter 2's Water Budget section and in maintaining groundwater levels above those identified in Chapter 5 by reducing groundwater pumping or enhancing net recharge into the groundwater aquifer. The sustainability indicators are measured directly or by proxy, with groundwater elevation used as either the direct or proxy indicator. Table 7-2 summarizes of how the projects and management actions in this GSP will address the applicable sustainability indicators for the Basin. Seawater intrusion is not applicable to the Basin, due to distance from the Pacific Coast.

Physical benefits of the projects and management actions in the GSP are described under each project and action in Section 7.3 and Section 7.4, below.



Activity	Sustainability Indicator						
	Chronic Lowering of Groundwater Levels	Reduction of Groundwater Storage	Degraded Water Quality	Subsidence	Depletions of Interconnected Surface Water		
Project 1: Flood and Stormwater Capture	Would increase recharge in the Basin, directly contributing to groundwater levels.	Would increase recharge in the Basin, directly contributing to groundwater storage.	Would contribute to groundwater levels through increased recharge, reducing groundwater quality degradation associated with declining groundwater levels.	Would support maintaining groundwater levels in the Basin, reducing potential for subsidence.	Increasing groundwater recharge with flood and stormwater capture would reduce the potential for groundwater levels to decline and negatively impact surface water flows.		
Project 2: Precipitation Enhancement	Increases precipitation and associated groundwater recharge; reduces groundwater pumping because increased precipitation would reduce irrigation needs.	Increases volume of stored groundwater; reduces groundwater pumping	Would increase groundwater recharge, reducing groundwater quality degradation associated with declining groundwater levels.	Reduced groundwater pumping and increased groundwater recharge reduces the cause of subsidence	Would increase surface water flows in the Basin and increase groundwater recharge, which togethe would reduce the potential for negative surface water flow impacts associated with decreasing groundwater levels.		
Project 3: Water Supply Transfers/Exports	Would allow for increased stormwater capture without interfering with downstream water rights, directly contributing to groundwater levels.	Would allow additional groundwater recharge of stormwater, directly contributing to groundwater storage.	Would allow for increased groundwater recharge, reducing groundwater quality degradation associated with lowering of groundwater levels.	Would increase potential groundwater recharge, reducing the potential for subsidence.	Would increase groundwater recharge, which would reduce the potential for negative surface water flow impacts associated with decreasing groundwater levels.		
Project 4: Improve Reliability of Water Supplies for Local Communities	Would provide an alternate pumping supply for CCSD, CMWC and VWSC customers to reduce water supply reliability issues caused by historical groundwater level reductions in the Basin.	N/A	Provides for improved water quality in the potable water system, and through construction of compliant wells, reduces potential for groundwater quality impacts of improperly designed/constructed wells and failing wells within CCSD and VWSC systems.	N/A	N/A		
Management Action 1: Basin-Wide Economic Analysis	Would evaluate the long-term economic impact in dramatic changes to groundwater use and le		Il allow the region to plan for economic changes if implementation	n is pursued and help avoid econol	nically catastrophic decision-making that could result		
Management Action 2: Pumping Allocations in Central Basin Management Area	Would limit groundwater pumping, with allocations decreasing over time until groundwater pumping reaches sustainability	Reducing groundwater pumping will help decrease the reduction of groundwater storage associated with high levels of pumping.	Reducing groundwater pumping will help alleviate groundwater degradation associated with lowering of groundwater levels.	Reduced groundwater pumping would reduce the risk of subsidence associated with lowering of groundwater levels.	Reduced groundwater pumping would help protect groundwater levels, thereby reducing the potential for negative impacts to surface water flows associated with lowering groundwater levels.		
Adaptive Management	Adaptive management actions would be triggered if groundwater levels decrease sufficiently or do not demonstrate adequate recovery as projects are implemented. Adaptive management projects that are implemented would be selected because they would help address these sustainability indicators.						
Notes: CCSD = Cuyama Community Se CMWC = Cuyama Mutual Water VWSC = Ventucopa Water Suppl	Company						





This page intentionally left blank.

Draft Groundwater Sustainability Plan Projects and Management Actions







#### 7.3.2 Overdraft Mitigation

The proposed projects and management actions would support maintenance of groundwater levels above minimum thresholds through increased recharge or through reductions in pumping. Overdraft is caused when pumping exceeds recharge and inflows in the Basin over a long period of time. Improving the water balance in the Basin will help to mitigate overdraft.

#### 7.3.3 Water Balance Management for Drought Preparedness

Communities in the Basin rely on groundwater to meet water needs. During drought, groundwater becomes more important due to limited precipitation. Projects that support groundwater levels through increased recharge help to protect groundwater resources for use during future drought, as well as help protect the Basin from the impacts of drought on groundwater storage. Projects that reduce pumping will help manage the Basin for drought preparedness by reducing demands on the Basin both before and during drought, supporting groundwater levels in non-drought years, and decreasing the impacts of drought on users, reducing the need to increase pumping when precipitation levels are low.

## 7.4 Projects

Projects included in this GSP are generally capital projects that could be implemented by the CBGSA or its member agencies that provide physical benefits to enhance supplies.

#### 7.4.1 Flood and Stormwater Capture

Flood and stormwater capture would include infiltration of stormwater and flood waters to the groundwater basin using spreading facilities (recharge ponds or recharge basins) or injection wells. Spreading basins are generally more affordable than injection wells because water does not need to be treated prior to recharge into the Basin. While specific recharge areas have not yet been selected, areas of high potential for recharge were identified north and east of the Cuyama River near the Ventucopa Management Area, as well as in select areas of the Central Management Area. It is likely that locating spreading facilities near the Cuyama River represents the easiest method of capturing and recharging flood and stormwaters. Agricultural lands may be used in lieu of or in addition to specialized spreading facilities, or installation of "mini dams" on the Cuyama river to slow flows and increase in-stream recharge. The likeliest of these flood and stormwater capture and recharge options to be implemented is the use of spreading basins, because it will maximize volumes of water captured. Agricultural spreading is usually achieved through intentional overirrigation; in the Basin, agricultural irrigation uses groundwater, and new facilities would still be required to implement agricultural spreading that would not negatively impact groundwater levels. Mini dams could have negative environmental impacts and would not capture as much flow as dedicated spreading basins.

This project would include development of a feasibility study to identify flood capture and recharge locations and to refine the potential yield and cost, as well as determine the downstream impacts of implementation and how to address potential downstream supply challenges implementation may create.





#### Public Notice and Outreach

Project notice and outreach would likely be conducted during implementation of a flood and stormwater capture project. Some of this outreach would likely occur as part of the California Environmental Quality Act (CEQA) process (see below), though additional outreach may be conducting depending on public perception of the proposed project. Public notice and outreach is not anticipated during development of the feasibility study, beyond potential outreach to landowners whose property is identified as potential sites for spreading facilities.

#### **Permitting and Regulatory Processes**

Completion of a feasibility study would not require any permits or regulatory approvals beyond approval of the governing board for the agency funding the study or contracting with any potential consultant who may be retained to complete the analysis.

Implementation of a flood and stormwater capture and recharge project would require construction permits, streambed alteration agreements for diversions from the Cuyama River, CEQA approvals, and potential 401 permits from U.S. Army Corps of Engineers. Additional permits may be required to complete construction and initiate operation of spreading facilities. The CBGSA would need to secure easements to or purchase the land for the spreading facilities. Additionally, the CBGSA may need to negotiate surface water rights agreements with downstream users to avoid violating existing water rights.

#### **Project Benefits**

Implementation of flood and stormwater capture projects would provide additional infiltration into the Basin, which would increase the volume of groundwater in the Basin, reducing overdraft and increasing available supply. The 2015 *Long Term Supplemental Water Supply Alternatives Report* (Santa Barbara County Water Agency [SBCWA], 2015), completed an analysis of potential stormwater recharge options along multiple rivers in Santa Barbara County, including Cuyama River. The analysis assumed the Cuyama River would experience sufficient flows for stormwater recharge three of every 10 years, and a maximum available stormwater volume during those events as 14,700 acre-feet (AF). Capturing this volume of water would require 300 acres of land for spreading facilities, and could provide a up to 4,400 acre-feet per year (AFY) of stormwater (averaged over 10 years), assuming the maximum event year supply is captured. Benefits of an implemented floodwater/stormwater capture project would be measured by the volume of flow entering the spreading facility, less an assumed percentage of evaporative loss.

Actual benefits could be lower once evaporative loss is accounted for, and if the final design for spreading facilities is not sized for the maximum storm event, or if the maximum event year is not realized as frequently as anticipated. If coupled with precipitation enhancement (see Section 7.3.2), additional benefits may be realized, though some overlap in benefits may occur.

#### **Project Implementation**

The circumstance of implementation for a flood or stormwater capture project would be if the refined feasibility study recommends a project and finds it is both cost effective and would result in meaningful





volume of supply. The circumstance of implementation for the feasibility study is now, to determine the potential for flood and stormwater capture as a future means of contributing to Basin sustainability.

Implementation of the feasibility study would be undertaken by the CBGSA, which would hire a consultant to perform the analysis. In addition, the CBGSA would initiate coordination activities with downstream users to evaluate the potential for a stormwater capture project in the Basin to affect downstream users' supply reliability and develop potential projects or actions to offset supplies that may be diverted by stormwater capture and recharge in the Basin.

Implementation of spreading facilities for stormwater capture would require land acquisition, construction of spreading facilities, diversion from Cuyama River, and associated pipelines and pumps. If pursued, the CBGSA anticipates implementing the project either directly or through one of its member agencies.

#### **Supply Reliability**

The success of a flood and stormwater capture project depends on the frequency of precipitation events that result in sufficient flows for capture and recharge, the recharge capacity of the spreading facilities, and the location of flows in relation to the diversion point to the spreading facilities. Rainfall is generally limited to November through March in the region, and total rainfall is low, averaging 13 inches over the last 50 years (see Water Budget section of Chapter 2). The project would allow for the limited surface water flows to be captured and used, and if implemented, a flood and stormwater capture project would improve supply reliability in the Basin by increasing groundwater recharge, allowing more water to be available to Basin users.

#### Legal Authority

The CBGSA has the legal authority to conduct a feasibility study for flood and stormwater capture and recharge project. Once a preferred alternative is identified by the feasibility study, the CBGSA or one of its member agencies would implement the project. Implementation of the project would also depend on the outcomes of a water rights evaluation to clarify the CBGSA's ability capture flood and stormwater without impeding downstream water rights. If this project would affect downstream water rights, the CBGSA would need to negotiate an exchange with downstream users to avoid adverse downstream effects.

Implementation would require acquisition of targeted land for spreading facilities, which may require purchase or an easement to allow for project implementation. As public water supply agencies, any of the CBGSA members have authority to implement the project once land is acquired and applicable permits secured.

#### **Project Costs**

Implementation costs would vary depending on the ultimate size and location of the spreading facilities, and any compensatory measures required for downstream users. Per acre-foot costs would also vary depending on the amount of stormwater captured and successfully recharged. The primary cost for implementation of spreading facilities is the land purchase cost. Because the project would capture flood





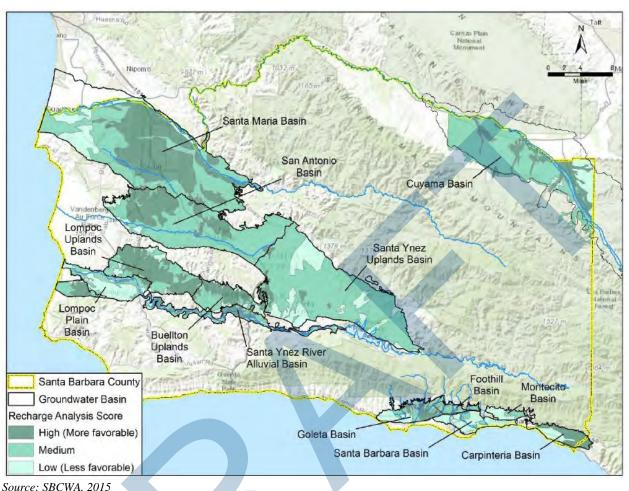
and stormwater (as opposed to imported or purchased water), there would be no supply costs to operate the project. The 2015 report estimated flood and stormwater capture and recharge from Cuyama River using spreading basins would cost \$600 to \$800 per AF (SBCWA, 2015).

#### **Technical Justification**

The use of spreading facilities for groundwater recharge is common in many areas across the state where groundwater basins are used for storage. The 2015 Long Term Supplemental Water Supply Alternatives Report (SBCWA, 2015) provides the basis for the estimated maximum volume of water that could be recharged by a flood or stormwater capture and recharge project. The storage potential of the Basin is based on the highest historical storage less the current storage, with the difference being unused storage potential. The Cuyama Basin has a high storage potential, greater than 100,000 AF, meaning it would be able to accommodate recharge of more than 100,000 AF. The size of the spreading facility(ies) is based on the volume of water available for capture, and the recharge factor of a proposed site. The volume of water that could be recharged is based on the volume of water that could be diverted off of the river during peak storm flow events. Recharge potential was determined by analyzing the existing groundwater depth and hydrological soil type, and infiltration rates based on relative infiltration rate for hydrologic soil groups. High recharge potential were areas with hydrologic soils in group A/B, and had infiltration rates of 0.6 feet per day. As shown in Figure 7-2, the majority of the Basin located in Santa Barbara County has medium or high potential for groundwater recharge, with the highest potential east of the Cuyama River in the Ventucopa Management Area. The 2015 report was limited to Santa Barbara County and does not cover the portions of the Basin located in Ventura, San Luis Obispo, and Kern counties.







#### Figure 7-2: Groundwater Recharge Potential in Santa Barbara County

The 2015 report recommended additional studies to refine the high-level analysis in the report. Under this project, the CBGSA would develop a study to refine the areas of potential recharge, including areas of the Basin with potential to provide land for spreading facilities that were excluded from the 2015 report due to being located outside of Santa Barbara County. The feasibility study would, calculate the potential evaporative loss, evaluate alternatives to determine the preferred size and location of spreading facilities, refine costs for the alternatives, and calculate the potential supply from implementation of the preferred alternative.

#### **Basin Uncertainty**

This project would take advantage of the uncertain rainfall in the region and capture it for future use when precipitation levels are high. This would help bolster groundwater supplies and improve supply reliability in the Basin.





#### **CEQA/NEPA** Considerations

The feasibility study would not trigger CEQA or National Environmental Policy Act (NEPA) actions because it does not qualify as a project under either program. If a flood and stormwater capture project is implemented, CEQA would be required and completed prior to construction. NEPA would only be required if federal permitting, such as a 401 permit from U.S. Army Corps of Engineers, or if federal funding is pursued.

#### 7.4.2 Precipitation Enhancement

A precipitation enhancement project would involve implementation of a cloud seeding program to increase precipitation in the Basin. This project would target cloud seeding in the upper Basin, southeast of Ventucopa, and would include injection of silver iodide into clouds to increase nucleation (the process by which water in clouds freeze to then precipitate out). Based on the findings of the *Feasibility/Design Study for a Winter Cloud Seeing Program in the Upper Cuyama River Drainage, California* (SBCWA, 2016), such a program would use both ground-based seeding and aerial seeding to improve the outcomes of the program. Ground-based seeding would be conducted using remote-controlled flare systems, set up along key mountain ridges and could be automated. Aerial seeding would use small aircraft carrying flare racks along its wings to release silver iodide into clouds while flying through and above them.

Precipitation enhancement modeling assumed cloud seeding would increase precipitation by 10 percecnt from November through March, the rainiest part of the year for the Basin, for an average annual increase in precipitation of about 16,000 AF. With this assumption regarding precipitation increase, the numerical modeling estimated that an increase of 1,500 AF of additional annual average supply within the Basin over 50 years could be achieved.

This project would complete a detailed study to refine the potential yield and cost of implementation in the Basin.

#### Public Notice and Outreach

Completion of a detailed study would include at least one public meeting (potentially at an existing governing board meeting) to present the details of a precipitation enhancement project, costs and benefits, as well as provide an opportunity to receive comments from the public about potential concerns. If a precipitation enhancement project is pursued for implementation, it would not require public notice or outreach, except for approval by a governing body for the CBGSA that would occur in a public meeting.

#### **Permitting and Regulatory Processes**

Completion of a study to refine the feasibility of a precipitation enhancement project would not require any permits or undergo a regulatory process. If a precipitation enhancement project is pursued for implementation, it is expected to be implemented under the existing SBCWA program, and would be covered under existing permits for that program.





#### **Project Benefits**

The *Feasibility/Design Study for a Winter Cloud Seeing Program in the Upper Cuyama River Drainage, California* (SBCWA, 2016) found that cloud seeding activities both in the region and in other locations around the world resulted in increased precipitation. This increase was found to be an increase in duration, rather than intensity. The existing cloud seeding program in Santa Barbara County was estimated to increase precipitation between 9 and 21 percent between December and March. The feasibility study estimated average seasonal increases of 5 to 15 percent if this program is implemented.

Based on a 10 percent increase in precipitation between November and March, modeling demonstrates that total benefit of 4,200 AF could be achieved over a 50 year period. This includes an annual average of 400 AF of deep percolation, 400 AF available in stream seepage, and 700 AF in boundary flow. There would also be an average annual increase in Cuyama River outflow of 2,700 AF. Figure 7-3 shows the potential long-term benefits of a precipitation enhancement program. Actual benefits would be measured by evaluating rainfall data after seeding compared to long-term average rainfall in non-seeded years.

The project would complete a refined feasibility study to determine the expected precipitation yield and costs of a precipitation enhancement project. Expected benefits would be refined in that study, prior to the CBGSA making a decision to implement a precipitation enhancement program.

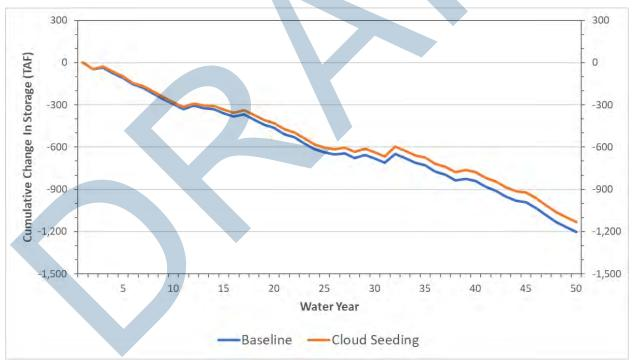


Figure 7-3: Potential Change in Groundwater Storage from Precipitation Enhancement





#### **Project Implementation**

The circumstance of implementation for a precipitation enhancement project would be if the refined project study determines it is a cost-effective measure likely to result in meaningful increases in precipitation in the Basin. The circumstance of implementation for the refined study is current conditions, where the CBGSA is ready to consider implementation of precipitation enhancement to support reduced overdraft in the Basin.

Implementation of this project would require installation of two or three additional ground-based seeding sites, referred to as AHOGS. Each AHOGS site would include:

- Two flare masts, which each hold 32 flares and includes spark arrestors to minimize fire risk
- A control box with communications system, firing sequence relays and controls, data logger, and battery
- A solar panel/charge regulation system to power the site
- Cell phone antenna
- Lightning protection

Aerial seeding would require outfitting the appropriate plane with flare racks.

Implementation of this project would likely be achieved by incorporating it into the existing precipitation enhancement activities being implemented by the SBCWA. Because implementation would be achieved through an existing program, the CBGSA does not anticipate needing to purchase and install new models or control systems beyond those necessary for the additional seeding sites and equipment.

#### Supply Reliability

Precipitation enhancement has been shown to provide measurable benefit to regions when implemented thoughtfully. Although the amount of precipitation increase that the project could provide is uncertain, evidence suggests potential for an average annual increase of 0.5 to 2.5 inches if this project is implemented (SBCWA, 2016), which would help to improve overall supply reliability in the Basin by increasing precipitation, reducing the need for groundwater pumping and increasing groundwater recharge. This project is not dependent on existing supplies or imported supplies for successful implementation and benefits to the Basin.

#### Legal Authority

The project would be implemented by the SBCWA, one of the member agencies of the CBGSA. The SBCWA already implements precipitation enhancement in the region, and has the legal authority to expand the program within its service area, which includes the Basin.

#### **Project Costs**

The 2016 *Feasibility Study* (SBCWA, 2016) recommended installing two or three AHOGS units for ground-based seeding. Each AHOGS unit would cost \$30,000 to build and test, and between \$4,000 and

Draft Groundwater Sustainability Plan





\$6,000 each to install. Annual maintenance was estimated at \$10,000 each. There would be minimal costs associated with initiating aerial seeding for the Basin because it would be implemented as part of the existing precipitation enhancement efforts in the region. Operational costs for aerial seeding would include flight costs (\$550 per hour in 2016), and the cost of the seeding flares. Seeding flares in 2016 cost \$90 apiece, and up to 50 flares used aerially and approximately 25 flares per AHOGS site in the fourmonth project period. Annual set-up, take-down, and reporting costs for this project are estimated at \$15,000 for a combined ground-based and aerial seeding effort for the Basin, as well as personnel costs of \$5,000 per month.

The 2015 *Feasibility Study* estimated that ground-based seeding would cost \$45,500 to \$67,500 for four months, and aerial seeding would cost \$37,750 for four months, assuming that aircraft costs are funded by the existing program.

Total costs are expected to be between \$20 and \$30 per AF of water under this project, though exact costs would depend on the success of the program in a given year, and market conditions for project materials and aircraft time.

#### **Technical Justification**

Cloud seeding as a concept has existed for decades, and target nucleation of supercooled water droplets that exist in clouds. Supercooled water is water that has been cooled below freezing temperatures (0 degrees Celsius or 32 degrees Fahrenheit), but remains in liquid form, rather than frozen. Supercooled water above -39 degrees Celsius must encounter an impurity to freeze, referred to as freezing nuclei. In the 1940s, particles of silver iodide were discovered to be able to cause freezing of supercooled water droplets in clouds. Silver iodide is the most common freezing nuclei used for cloud seeding in which silver iodide is injected into clouds to promote precipitation. A research program in Santa Barbara County on cloud seeding was conducted in the 1960-70s in which silver iodide was released into "convective bands" as random "seeded" or "non-seeded" (no iodide) convective bands, and resulting precipitation measured by a large network of precipitation gauges. This studied evaluated both ground-based seeding and seeding by aircraft. Both methods found seeding resulted in a large area of increased precipitation. Additional studies in other regions in the 1990s found that additional precipitation from cloud seeding was a result of the increased duration of the precipitation event, rather than an increase in intensity. Cloud seeding has been conducted most winters since 1981 in portions of Santa Barbara and San Luis Obispo counties, which have had an estimated benefit of 9 to 21 percent increase in precipitation. The 2016 Feasibly Study for precipitation enhancement in the Upper Cuyama River Basin estimated a potential 5 to 15 percent increase in rainfall if a seeding project was implemented (SBCWA, 2016).





#### **Basin Uncertainty**

This project would improve precipitation yields in the Basin, helping to reduce the impacts of variable precipitation and providing for increased opportunities for groundwater recharge and stormwater capture. Further, increased precipitation duration and yields would reduce demands for groundwater for irrigation, reducing the risk of crop failure associated with water supply reliability challenges.

#### **CEQA/NEPA** Considerations

If this project is implemented, it is anticipated to be incorporated into the existing cloud seeding program implemented by SBCWA. The existing seeding program achieved CEQA coverage under the Santa Barbara Mitigated Negative Declaration (MND), finalized in 2013. This project would achieve CEQA coverage either under this existing MND, or Santa Barbara Water Agency would be required to prepare an addendum to the MND to incorporate the Cuyama Basin target area for the seeding program. Unless the project pursues federal funding, NEPA is not anticipated to be required.

#### 7.4.3 Water Supply Transfers/Exchanges

This project would evaluate the feasibility of purchasing transferred water and exchanging it with downstream users (downstream of Lake Twitchell) to allow for additional stormwater and floodwater capture in the Basin without violating water rights of downstream users. The study would be coordinated with the floodwater and stormwater capture in Section 7.3.1, as the feasibility of such an exchange would affect the maximum volumes of stormwater that would be captured under that project. If the feasibility study finds there is limited interest from downstream users, implementation would not be pursued.

#### **Public Notice and Outreach**

Public noticing would not be required for the feasibility study though outreach would be conducted as part of the study to determine willingness of downstream users to participate in an exchange.

#### **Permitting and Regulatory Processes**

No permits or regulatory processes would be necessary for development of the feasibility study. Agreements would need to be executed to secure additional water supply for use in a transfer/exchange, as well as to exchange water with downstream users. No other permits are anticipated to be required to implemented water transfers/exchanges.

#### **Project Benefits**

Implementation of a water transfer/exchange program would allow the CBGSA to increase stormwater capture if the Flood and Stormwater Capture project (see Section 7.3.1) is implemented because it would reduce the potential water rights conflicts that could arise from increased stormwater capture. The Basin does not have a physical connection to supplies outside the Basin, and is therefore limited in the types of projects that could be implemented to increase supplies. This project would allow the CBGSA to maximize the new water supply that could be available to the Basin if flood and stormwater capture is implemented. This project would be limited to the feasibility study, and would not have direct benefits. If





a water transfer/exchange program is implemented as a result of the outcomes of the feasibility study, benefits would be measured by the successful execution of transfer/exchange agreements and the increased capacity of the stormwater capture and spreading facilities made possible by these agreements. Water supply benefits would be measured by the volume of water captured above the volume that would have been allowed had the transfer/exchange agreements not been implemented.

#### **Project Implementation**

The circumstance for implementation of the feasibility study would be exploration of the feasibility of flood and stormwater capture and recharge (see Section 7.3.1). Implementation of this project would occur if downstream users expressed interest in participation in water transfers/exchanges and the feasibility study determined the potential increase in supply that transfer/exchanges would provide is cost effective for achieving supply reliability and groundwater sustainability goals.

The CBGSA would develop the feasibility study in coordination with the Flood and Stormwater Capture Project's feasibility study. Based on the outcomes of the two feasibility studies and the level of interest of downstream users, the CBGSA would determine whether implementation of a transfer/exchange project is a preferred action for the CBGSA. Implementation of the transfer/exchange program would entail coordination amongst participants: the CBGSA, agencies who own the water to be used in the transfer, and downstream users who participate in the exchange.

#### **Supply Reliability**

Transfers and exchanges would require access to a reliable water supply from outside the Basin currently owned by an agency that has sufficient water rights to be willing to sell a portion of their water to the CBGSA for this project. Because this project would be used to increase the capacity of the stormwater capture project, benefits would be experienced only following a heavy precipitation event. It is likely that in years with large precipitation events, other parts of the state will also experience wet winters, increasing available supplies from sources like the State Water project, or other surface water supplies. The feasibility study would require an evaluation of supply reliability, and explore the potential mechanisms for a successful transfer/exchange program that would account for the uncertainty of precipitation events on a year-to-year basis and available supply and potential benefit to the Basin.

#### Legal Authority

The CBGSA, through its member water supply agencies, has the legal authority to enter into transfer and exchange agreements with other water suppliers and users. The CBGSA does not have the authority to increase its stormwater capture at a level that would impede downstream senior water rights holders from accessing their water rights, making this project a critical component of an expanded capacity stormwater project (beyond what could be achieved without this project).





#### **Project Costs**

A feasibility study would likely cost between \$100,000 and \$200,000 to complete, including outreach to downstream water users and potential sources of supply for the transfer/exchange program. Costs to implement a transfer and exchange program would be evaluated in the feasibility study and are estimated to range from \$600 to \$2,800 per AF. Costs would vary depending on the details of the transfer/exchange, source of new water, and parties involved.

#### **Technical Justification**

A transfer/exchange program would be at minimum a one-to-one exchange, meaning for each AF of water provided to downstream users through the program, the CBGSA could capture an additional AF of stormwater. The feasibility study would identify which supplies could be purchased to exchange with downstream users, based on supply availability, connectivity to downstream users, willingness of supply owners to participate, and cost. One purpose of the feasibility study would be to determine a preferred alternative for the transfer/exchange program, and provide a technical justification of the preferred program. If technical justification cannot be made, the program would be considered infeasible and would not be pursued.

#### **Basin Uncertainty**

The transfer/exchange project would help address uncertainty in the basin by allowing the CBGSA to increase groundwater recharge, using years with surplus surface water flows to supplement groundwater during dry years by increasing the volume of stormwater that can be captured without interfering with downstream users' water rights.

#### **CEQA/NEPA** Considerations

Development of a feasibility study would not trigger CEQA or NEPA. If water exchanges or transfers do not require construction of new facilities, they are unlikely to be considered projects under CEQA or NEPA because the original CEQA or NEPA documentation for the diversion and conveyance facilities used for the transfer/exchange would have addressed the full capacity of those facilities. Because this project would not construct additional facilities for the transfer/exchange of water, it would not require CEQA or NEPA. Changes to stormwater capture and recharge facilities that may result from this feasibility study would receive CEQA and NEPA coverage under those facilities' environmental documentation.

#### 7.4.4 Improve Reliability of Water Supplies for Local Communities

The Basin is experiencing overdraft in the Central and Ventucopa management areas, which are the population centers of the Basin. Domestic water users in these areas are experiencing water supply reliability challenges, and in the 2012-2016 drought experienced well failures. While the following actions would not affect the water budget in the Basin, they are intended to address ongoing water supply reliability issues affecting these communities. CCSD only has a single well to serve its customers, and no redundancy in its system. This management action would include consideration of opportunities to improve water supply reliability for Ventucopa and within the CCSD service area. Potential projects that





would be considered under this management action include a replacement well for CCSD Well 2, which is currently abandoned, and improvements to Ventucopa Water Supply Company's (VWSC's) existing well. While specific information is not available for improvements (and are therefore not discussed below) for the town of Cuyama, which is served by the CMWC, the CBGSA also supports potential future actions to benefit the town of Cuyama as well.

#### **CCSD** Replacement Well

The CCSD Replacement Well would drill a new well in CCSD's service area to replace Well 2, which has been abandoned due to an electrical failure that damaged the well and pumping equipment and subsequent damage the well incurred when an attempt was made to remove the pump. A replacement well for Well 2 was attempted, but found to produce water that was unsuitable for potable use due to the design and construction of the well. Construction of the new well would include:

- Drilling, installing, and testing a new well
- Installing a well head, submersible well pump, and electrical panel
- Construction of an 8-inch pipeline to connect the new well to CCSD's system

#### Ventucopa Well Improvements

The Ventucopa Well Improvements would construct a new water supply pump, pipelines, and meters for the existing Ventucopa Well 2 and seek approval for the well's use for drinking water from the County of Santa Barbara's Department of Health Services (DHS). These improvements would:

- Install a pump, electrical service, and controls at Well 2
- Construct an 8-inch pipeline from Well 2 to Ventucopa's existing hydropneumatic tank
- Install meters at Well #1 and Well 2
- Install a SCADA system for Well 2
- Install piping, valves, and inline mixer to blend water from Well 1 and Well 2

#### **Public Notice and Outreach**

Public notice and outreach would not be required beyond that necessary for approval at a public Board of Directors meeting or applicable CEQA.

#### **Permitting and Regulatory Processes**

CCSD's new well construction would require acquisition of a well drilling permit and approval of well design and well completion report. It would also require well testing that demonstrates the new well is capable of producing water that is suitable for drinking water. In addition to a well drilling permit from the County, CCSD's existing water system permits would need to be revised to include the new well and associated features.





Improvements to VWSC's well would require compliance with Santa Barbara County's regulations for water systems in the unincorporated county. VWSC would need to acquire the appropriate well drilling permits from the County as well as receive DHS certification of the suitability of the upgraded well for potable use before water from Well 2 can be delivered to customers.

#### **Project Benefits**

These projects would improve supply reliability for Ventucopa and CCSD residents and customers by creating system redundancies and upgrades to address challenges with meeting existing demands associated with aging and failing infrastructure. As planned, up to 460 gallons per minute could be made available to CCSD and up to 55 gallons per minute available to VWSC as a result of this project. Benefits of this project would be measured by the volume of water produced by the two improved wells and reduction in the number of days system failures threaten access to water supplies.

#### **Project Implementation**

The circumstance of implementation for this project is identified need for system improvements to meet public health and safety concerns. Both CCSD and VWSC have documented challenges with their water supply systems, including lack of redundancy, wells that do not adequately meet domestic water supply requirements, and limited capacity (CCSD, 2018; VWSC, 2007).

The two components of this project would be implemented by their respective system owners, CCSD and VWSC. CCSD would be responsible for planning, design, construction, testing, and permitting of the new Well 4, while VWSC would be responsible for planning, design, construction, testing, and permitting of the Well 2 improvements.

#### Supply Reliability

This project would improve supply reliability to customers through system improvements designed to address known issues with accessing and conveying groundwater suitable for potable use.

#### Legal Authority

CCSD owns the property for the proposed well site, and has the legal authority to design and construct a new well. As the owner-operator of the CCSD system, CCSD also has the legal authority to connect the new well to its existing distribution system and deliver water from the new well to customers once all appropriate permits have been acquired.

VWSC already owns Well 2 and the other existing components of the proposed project. It has the legal authority to implement projects that serve the water supply needs of its customers, and once all appropriate permits have been acquired, is legally able to connect Well 2 to its existing system.





#### **Project Costs**

In total, these improvements are expected to cost approximately \$1,175,000.

CCSD's 2018 Engineering Report for Well 4 estimated project costs of \$489,800 for drilling and \$485,280 for equipping, for a total cost of \$975,080 (CCSD, 2018).

VWSC's 2007 *Ventucopa Water System Evaluation Report* estimated the well improvements included in this GSP would cost \$191,200 (VWSC, 2007). Costs are assumed to have increased since 2007, and well improvements are currently expected to cost approximately \$200,000 to implement.

#### **Technical Justification**

Both components of this project have completed initial planning efforts. Preliminary engineering and design has been completed for the CCSD Well 4 improvements, including the 2018 Engineering Report and preliminary design drawings. VWSC's well improvements were described and evaluated in the 2007 Evaluation Report. Implementation of this project would include final design for all components, as well as testing to ensure that well improvements meet the needs they are designed to address.

#### **Basin Uncertainty**

These improvements would reduce uncertainty associated with supply reliability in CCSD and VSWC's service areas.

#### **CEQA/NEPA Considerations**

Well drilling permits are a discretionary action in Santa Barbara County, which would trigger CEQA. CCSD and VSWC would need to complete the appropriate CEQA document to comply with these requirements prior to construction of this project. The project would not trigger NEPA unless federal funding or permits are required for completion of the project. The size and location of the project indicates it is unlikely to require federal permits, and NEPA is likely to only be required if federal funding is pursued.

# 7.5 Water Management Actions

Water management actions are generally administrative locally implemented actions that the CBGSA or its member agencies could take that affect groundwater sustainability. Typically, management actions do not require outside approvals, nor do they generally involve capital projects.

#### 7.5.1 Basin-Wide Economic Analysis

Changes to pumping in the Basin and access to water supplies may have economic consequences given that the Basin is dominated by agricultural land uses that are dependent on groundwater availability. Implementation of stormwater capture may require purchase of agricultural land for the spreading facilities, which could affect agricultural output in the region. The small population of the Basin limits the available revenue to fund projects. This Project would entail developing a study of the economic impacts





of the projects and management actions included in the GSP. This would include an evaluation of how implementation of the project could affect the economic health of the region and on local agricultural industry. It would also consider the projected changes to the region's land uses and population and whether implementation of these projects would support projected and planned growth. The economic analysis would be considered by the CBGSA when deciding whether to implement a proposed project and potential when to implement the projects.

#### **Public Notice and Outreach**

This project is a study and would not require public notice or outreach. The results of the economic analysis will be presented at Stakeholder Advisory Committee (SAC) and CBGSA Board meetings.

#### **Permitting and Regulatory Processes**

No permits or regulatory approvals would be required to complete the economic analysis.

#### **Project Benefits**

The economic analysis would provide information to the CBGSA regarding the potential economic benefits and drawbacks to implementation of different projects under the GSP. This project would not provide direct benefits as related to water supply or groundwater sustainability, but would allow the CBGSA to move forward with implementation of projects that would continue to sustain local economies and would not inadvertently cause substantial economic harm, which could affect the ability of a proposed project to continue to provide benefits.

#### **Project Implementation**

The circumstance of implementation for this project would be consideration of the implementation of any project included in this GSP or otherwise considered by the CBGSA. The CBGSA would implement this project with the assistance of an economic consultant that would complete the analysis based on data for the region and information provided by the CBGSA.

#### **Supply Reliability**

This project is a study and does not depend on any water supply for implementation or successful completion.

#### Legal Authority

The CBGSA is a joint-powers authority with authority to authorize an economic study for the projects in this GSP.

#### **Project Costs**

A basin-wide economic analysis is expected to range from \$80,000 to \$120,000 in costs, depending on the available data and level of analysis desired. Exact costs would be determined during selection of the economic analyst.





#### **Technical Justification**

This project is a study that would use economic methods and analysis tools consistent with the standards and practices of the industry.

#### **Basin Uncertainty**

This project would help understand the economic uncertainty around implementation of the projects in this GSP. Improved understanding of the economic implications of a project would help the CBGSA decide which projects should move forward to support basin sustainability without unintended consequences that could increase overall uncertainty in the basin, including uncertainty regarding groundwater demands in the basin associated with the local and regional economy.

#### **CEQA/NEPA** Considerations

As a study, the basin-wide economic analysis would not trigger CEQA or NEPA.

#### 7.5.2 Pumping Allocations in Central Basin Management Area

As described in Section 2.3 of this GSP, the Basin is in overdraft conditions and to achieve balanced pumping and recharge groundwater users must decrease pumping by approximately 67 percent, in the absence of projects that increase recharge in the Basin or otherwise offset demands. While the projects identified in Section 7.3 would increase the water available to users in the Basin through increased recharge and precipitation, they are not expected to reduce the groundwater deficit sufficiently to achieve the Basin's sustainability goals. As such, the CBGSA is intending to implement pumping allocations.

Outlined here is a framework for how CBGSA would develop and implement pumping allocations in the Basin. This project would involve development of pumping allocations in the Central Basin Management Area. No pumping allocations would apply to the Ventucopa Management Area or to users outside of a Management Area. CCSD would be provided allocations based on historical use, and would not be required to reduce pumping over time, but would be limited in how much pumping could increase in the future.

There are four key steps to developing pumping allocations:

- 1. Determine the native Sustainable Yield of the Basin
- 2. Allocate sustainable yield of native groundwater to users based on:
  - a. Historical use
  - b. Land uses and irrigated areas
- 3. Determine how new/additional supplies would be allocated
- 4. Develop a timeline for reducing pumping to achieve allocations over time





#### Native Sustainable Yield of the Basin

The native sustainable yield of the Basin, the volume of water that can be extracted from the Basin annually without affecting overall groundwater storage, in the absence of additional supply enhancement projects or activities, is estimated at about 20,000 AFY, as described in the Water Budget section of Chapter 2. The native sustainable yield of the Basin represents the volume of groundwater that can be allocated. Because pumping allocations would only be imposed on users in the Central Basin Management Area, the CBGSA would need to determine the native sustainable yield for only the Central Basin Management Area, which would be less than the overall sustainable yield of the Basin.

#### **Develop Allocations**

The CBGSA would develop allocations based on estimated historical use, existing land uses and total irrigated acreage. To the extent feasible, the CBGSA would determine historical use based on average water uses from the 20-year historical period from 1998 to 2017 that aligns with the historical period included in the water budget analysis completed in Chapter 2. Water use would be estimated either using remote sensing and land use data to estimate agricultural consumption or from data provided by pumpers in the Basin, including private pumpers and water agencies. CCSD's allocation would be based entirely on historical use, with an allowance for de minimis growth. CCSD would not be required to reduce use in the future under this action. As such, once CCSD's allocation has been determined, it would be removed from the total volume of groundwater available for allocation to non-CCSD users in the Central Basin Management Area.

A specific approach for allocation of pumping volumes among agricultural users in the Central Basin management area has not been determined. Potential options include allocation on the basis of historical use, on irrigated acreage, or on total acreage. The CBGSA would work with landowners and agencies to determine the appropriate approach for pumping allocations for agricultural users.

#### **Determine Allocation of New or Additional Supplies**

As the CBGSA implements projects in this GSP, additional groundwater supplies are expected to become available. These supplies would be used to reduce groundwater overdraft. The CBGSA anticipates that any new supplies made available through project implementation would be added to the total volume of water that would be allocated to agricultural users, because domestic needs would have already been met before water is allocated to agricultural users. The mechanism for accounting for additional water made available by project implementation would be determined when the allocation method is refined.

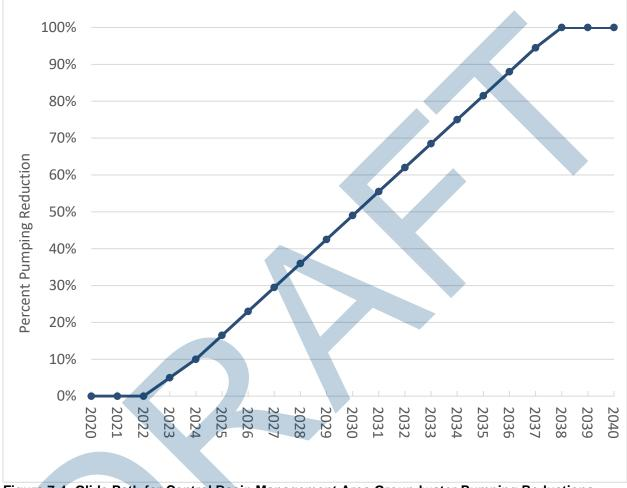
#### **Timeline for Implementation**

The required decreases in pumping volumes to achieve balanced groundwater use in the Basin may result in substantial reductions in water availability over current use. The CBGSA plans to complete the pumping allocation plan in 2022, with pumping reductions beginning in 2023 at 5 percent of the total required reduction to achieve sustainability, and an additional 5 percent reduction in 2024. From 2025 to 2038, pumping would be reduced by 6.5 percent annually, so as to achieve sustainability in the Basin in 2038. Figure 7-4 shows the planned pumping reduction in the Basin. Individual users would be expected to reduce pumping at different rates to achieve the overall pumping reductions and meet their individual





pumping allocations. The pumping allocation plan would identify how much each user or user-type would be required to reduce pumping annually to achieve the allocation and the overall Basin sustainability goals.



### Figure 7-4: Glide Path for Central Basin Management Area Groundwater Pumping Reductions Public Notice and Outreach

Development of a pumping allocation plan would require substantial public input to understand the potential impacts of pumping allocations and baseline needs that should be accounted for. The CBGSA anticipates that public outreach would include multiple public workshops and meetings, potential website presence or email announcements, along with other public notices for the workshops. The pumping allocation plan would be circulated for public comment before finalized, though final approval of the plan would be made by CBGSA in partnership with its member agencies.





#### Permitting and Regulatory Processes

Development of a pumping allocation plan would not require any permitting, but would require consideration of existing water rights and applicable permits and regulations associated with groundwater pumping in the Basin.

#### **Management Action Benefits**

A pumping allocation plan would identify how the region will achieve sustainable pumping in the Basin. Implementation and enforcement of a pumping allocation plan would directly reduce groundwater pumping. Benefits would be measured by the change in total volume of groundwater pumped from the Basin and how many users are in compliance with their pumping allocations.

#### **Management Action Implementation**

The circumstance of implementation for developing a pumping allocation plan is identification of unsustainable groundwater pumping practices in the Basin. The CBGSA recognizes recharge and pumping in the Basin are not balanced, and action must be taken to achieve sustainability. CBGSA would lead development of a pumping allocation plan, in partnership with its member agencies and local groundwater users. The planning process is expected to be completed in 2022, with allocations implemented beginning in 2023. Successful implementation would require compliance from groundwater users with the pumping allocation plan, and enforcement by the CBGSA and its member agencies. Successful roll-out of the pumping allocation plan would require substantial public outreach to inform users of their annual allocation and expected annual reduction in groundwater pumping. Mechanisms for enforcement would be outlined in the pumping allocation plan, and are expected to be enforced by CBGSA's member agencies.

#### **Supply Reliability**

This project does not rely on the supplies from outside the Basin because it is a planning effort that will result in conservation. It will support overall supply reliability by reducing overdraft in the Basin and moving the Basin towards sustainability.

#### Legal Authority

CBGSA has the authority to develop a pumping allocation plan, and will perform implementation and enforcement of allocations through metering, water accounting, and implementing pumping fees.

#### **Management Action Costs**

Development and initiation of a pumping allocation management and tracking program is expected to cost about \$300,000 to conduct the analysis, set up the measurement and tracking system and conduct outreach. Costs to implement the plan would depend on the level of enforcement required to achieve allocation targets and the level of outreach required annually to remind users of their allocation for a given year. The pumping allocation plan would include a cost estimate for enforcement and implementation. Annual management of the program is estimated to cost about \$150,000 per year.





#### **Technical Justification**

Pumping allocations would provide direct reductions of groundwater pumping. The pumping allocation plan would develop allocations based on historical use data and land use data, and would clearly describe the methodology and justification for the methodology used when setting pumping allocations.

#### **Basin Uncertainty**

The Basin is currently experiencing overdraft, and if current pumping practices continue conditions in the Basin are expected to worsen, increasing uncertainty regarding the availability of reliable groundwater supplies. Development of a pumping allocation plan would provide an opportunity to reduce overdraft-related uncertainty in the Basin by shifting pumping towards sustainable levels over time.

#### **CEQA/NEPA** Considerations

Development of a pumping allocation plan is not a project as defined by CEQA and NEPA and would therefore not trigger either. Reducing pumping over time is also not expected to trigger CEQA or NEPA because it does not meet the definition of a CEQA or NEPA project.

# 7.6 Adaptive Management

Adaptive management allows the CBGSA to react to the success or lack of success of actions and projects implemented in the Basin and make management decisions to redirect efforts in the Basin to more effectively achieve sustainability goals. The GSP process under SGMA requires annual reporting and updates to the GSP at minimum every 5 years. These requirements provide opportunities for the CBGSA to evaluate progress towards meeting its sustainability goals and avoiding undesirable results.

Adaptive management triggers are thresholds that, if reached, initiate the process for considering implementation of adaptive management actions or projects. For CBGSA, the trigger for adaptive management and CBGSA's next steps would be as follows:

- **Pumping reductions are more than 5 percent off the glide path identified in the pumping allocation plan:** CBGSA would evaluate why pumping allocations are not being met and implement additional outreach or enforcement, as appropriate. If the evaluation determines that the allocation is not feasible for users, the glide path and pumping allocation plan would be re-evaluated to confirm baseline water allocations are established correctly.
- If the Basin is within the Margin of Operational Flexibility, but trending towards Undesirable Results, and within 10 percent of the Minimum Threshold: CBGSA will implement one or more GSP projects that have not yet been implemented, or will reconsider implementation of projects included in the GSP that were found to be less feasible.
- If the Basin is experiencing Undesirable Results *and* is not demonstrating progress towards achieving Minimum Thresholds: CBGSA will implement one or more GSP projects that have not yet been implemented, and will reconsider implementation of projects included in the GSP that were found to be less favorable. If this does not result in demonstrable progress towards achieving





Minimum Thresholds, and the Basin is still experiencing Undesirable Results, CBGSA may reconsider implementation of projects considered, but not included, in the GSP, such as imported water via pipeline, municipal area rainwater capture, forest/rangeland management, or pumping allocation for Ventucopa Management Area.

# 7.7 References

- Cuyama Community Services District (CCSD). 2018. Well No. 4 Drilling and Equipping Project Engineering Report. February.
- Santa Barbara County Water Agency (SBCWA). 2015. Long Term Supplemental Water Supply Alternatives Report. December.
- Santa Barbara County Water Agency (SBCWA). 2016. *Feasibility/Design Study for a Winter Cloud Seeding Program in the Upper Cuyama River Drainage, California.* June.

Ventucopa Water Supply Company (VWSC). 2007. Water System Evaluation Report. February.